

Tab Beall
Attorney
913 B. Pegues Pl.
Longview, Texas 75601
p: 903-295-3708
f: 903-753-6831
e: tbeall@pbfcm.com
w: www.pbfcm.com

March 28, 2018

PANOLA COUNTY VICKI HEINKEL 110 S. SYCAMORE, STE. 216-A CARTHAGE, TEXAS 75633

RE: AGENDA REQUEST

Dear Mrs. Heinkel:

Please place the following on your next agenda for consideration on April 3, 2018: Consider acceptance of bid received on Resale Properties as follows:

Account #

**Purchaser** 

Bid Amount

00289-00090-00000

Ida Nell Sharp

\$3,000.00

Property Description: 1 BEING 1 ACRE, PART OF THE J HILL SURVEY, ABSTRACT 289, AS DESCRIBED ON WARRANTY DEED RECORDED IN VOLUME 506, PAGE 389 ON INSTRUMENT DATED APRIL 30, 1968 IN PANOLA COUNTY TEXAS AND BEING FURTHER IDENTIFIED ON THE TAX ROLLS AND RECORDS OF CARTHAGE INDEPENDENT SCHOOL DISTRICT ET AL UNDER ACCOUNT NUMBER 00289-00090-00000-000000.

Cause #1995-A-322, Carthage Independent School District vs. Robert Comstock, et ux

Please call if you have any questions.

Very truly yours,

Mandie Medlin Legal Assistant

# **BID ANALYSIS**

Cause #: 1995-A-322

Bid Amount: \$3,000.00

Previous Owner: ROBERT COMSTOCK, ET UX

Parcel #3527

Acct#: 00289-00090-00000-000000

Judgment Date: 7/30/2004

Date Bid Submitted: 3/14/18 Property Value at Judgment: \$2,890.00

Property Value today: \$4,000.00

Bidders Name: Ida Nell Sharp Date of Sale: 10/05/2004

Bidders Address: 875 CR 307 Minimum Bid at Sale: \$2,890.00

DEBERRY, TEXAS 75639

Redemption Expired: (6months from the date of the Sheriff's

was filed for a non-homestead property and

2 years for a homestead)

Sale Recording Date: 10/13/2006

## PROPERTY DESCRIPTION

BEING 1 ACRE, PART OF THE J HILL SURVEY, ABSTRACT 289, AS DESCRIBED ON WARRANTY DEED RECORDED IN VOLUME 506, PAGE 389 ON INSTRUMENT DATED APRIL 30, 1968 IN PANOLA COUNTY TEXAS AND BEING FURTHER IDENTIFIED ON THE TAX ROLLS AND RECORDS OF CARTHAGE INDEPENDENT SCHOOL DISTRICT ET AL UNDER ACCOUNT NUMBER 00289-00090-00000-000000.

**SITUS OR LOCATION: COUNTY ROAD 307** 

# JUDGMENT INFORMATION

 Tax Entity
 Tax Years
 Amount Due

 PANOLA COUNTY
 1981-2003
 \$1,666.17

 CARTHAGE ISD
 1976-2003
 \$4,191.52

**TOTAL:** \$5,857.69

#### COSTS

Court Costs \$342.00 (Payable to Panola County District Clerk)

Publication Fee: \$345.60 (Payable to Perdue Law Firm )
Ad Litem Fee: \$250.00 (Payable to Attorney Cora Myer)
Title Search Fee: \$100.00 (Payable to Perdue Law Firm)

Deed Recording Fee: \$ 30.00 (Payable to Panola County Clerk) this is to record after resale

(All cost must be paid prior to monies being disbursed to the taxing entities)

TOTAL: \$1,067.60

## PROPOSED TAX DISTRIBUTION -- 00289-00090-00000-000000

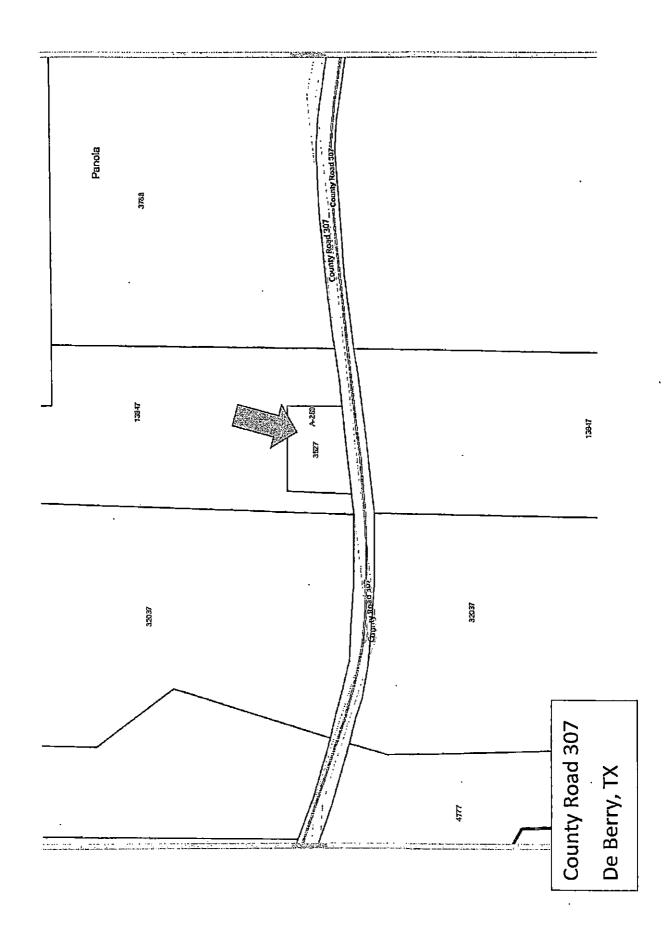
Bid Amount: \$3,000.00 Costs: \$1,067.60

Net to Distribute \$1,932.40


ENTITY AMOUNT TO DISBURSE

PANOLA COUNTY: (40%) \$772.96 CARTHAGE ISD: (60%) \$1,159.44

**TOTAL: \$1,932.40** 







## **BID ANALYSIS**

Cause #: 1995-A-322

Bid Amount: \$3,000.00

Date Bid Submitted: 3/14/18

Previous Owner: ROBERT COMSTOCK, ET UX

Parcel #3527

Acct#: 00289-00090-00000-000000

Judgment Date: 7/30/2004

Property Value at Judgment: \$2,890.00

Property Value today: \$4,000.00

Bidders Name: Ida Nell Sharp Date of Sale: 10/05/2004

Bidders Address: 875 CR 307 Minimum Bid at Sale: \$2,890.00

DEBERRY, TEXAS 75639

Redemption Expired: (6months from the date of the Sheriff's

was filed for a non-homestead property and

2 years for a homestead)

Sale Recording Date: 10/13/2006

#### PROPERTY DESCRIPTION

BEING 1 ACRE, PART OF THE J HILL SURVEY, ABSTRACT 289, AS DESCRIBED ON WARRANTY DEED RECORDED IN VOLUME 506, PAGE 389 ON INSTRUMENT DATED APRIL 30, 1968 IN PANOLA COUNTY TEXAS AND BEING FURTHER IDENTIFIED ON THE TAX ROLLS AND RECORDS OF CARTHAGE INDEPENDENT SCHOOL DISTRICT ET AL UNDER ACCOUNT NUMBER 00289-00090-00000-000000.

**SITUS OR LOCATION: COUNTY ROAD 307** 

#### JUDGMENT INFORMATION

 Tax Entity
 Tax Years
 Amount Due

 PANOLA COUNTY
 1981-2003
 \$1,666.17

 CARTHAGE ISD
 1976-2003
 \$4,191.52

TOTAL: \$5,857.69

#### COSTS

Court Costs \$342.00 (Payable to Panola County District Clerk)

Publication Fee: \$345.60 (Payable to Perdue Law Firm )
Ad Litem Fee: \$250.00 (Payable to Attorney Cora Myer)
Title Search Fee: \$100.00 (Payable to Perdue Law Firm)

Deed Recording Fee: \$ 30.00 (Payable to Panola County Clerk) this is to record after resale

(All cost must be paid prior to monies being disbursed to the taxing entities)

TOTAL: \$1,067.60

## PROPOSED TAX DISTRIBUTION - 00289-00090-00000-000000

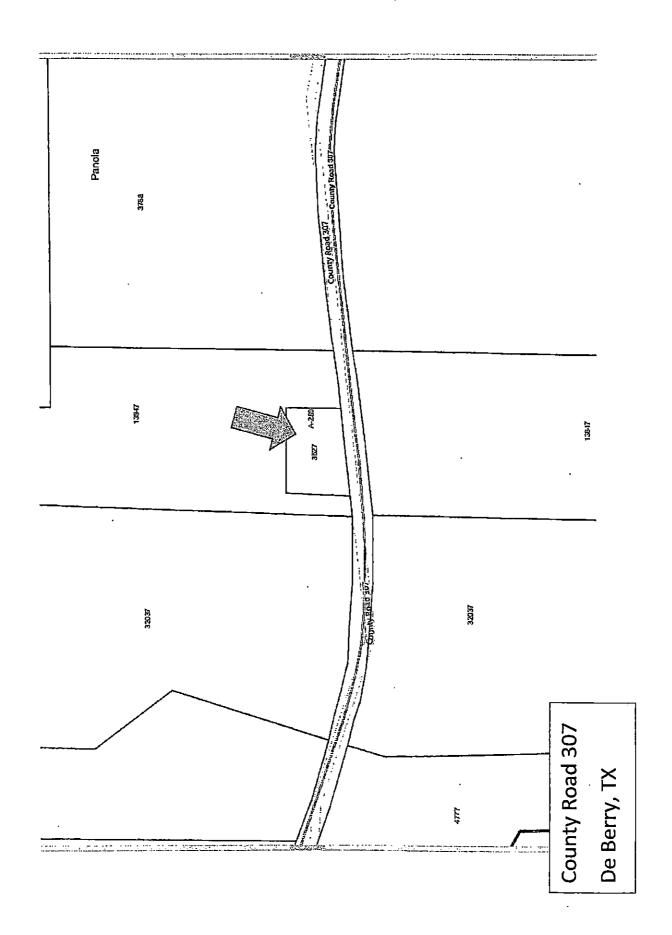
Bid Amount: \$3,000.00 Costs: \$1,067.60

Net to Distribute \$1,932.40

ENTITY AMOUNT TO DISBURSE


PANOLA COUNTY: (40%) \$772.96 CARTHAGE ISD: (60%) \$1,159.44

TOTAL: \$1,932.40



MapLink Page 1 of 1





32° 17.275', -94° 16.416'